

Technical Team Meeting #11

January 24, 2018
CDOT I-70 Mountain Corridor



1.INTRODUCTIONS AND OVERVIEW

- 2. PROJECT TT CHARTER
- 3.RESPONSES TO TECHNICAL TEAM ISSUES
- 4. OUTCOMES FROM ISSUE TASK FORCE MEETINGS
- ALIVE Meeting 1-18-18
- 5. OUTREACH SUMMARY
- 6. FOLLOW UP
- Focus Area 1 Matrix
- Traffic Operation Projections

- 7. DISCUSS PROPOSED SOLUTIONS
- Focus Area 2 Alignment
 - Mountain vs. Median decision locations
- Rockfall Toolbox
- Site Specific Criteria
- 8. OUTSTANDING ISSUES
- 9. DEVELOP CRITERIA FOR:
- 10. NEXT STEPS
- Process Check
- Corridor Baseline




INTRODUCTIONS AND OVERVIEW

Outcomes/Process to date:

- ➤ Developed Evaluation and Issue Specific Criteria
- ➤ Reviewed Engineering 101
- ➤ Reviewed Corridor long foot-by-foot Context
- ➤ Reviewed Focus Area 1
- ➤ Reviewed Safety Tool Box
- ➤ Direction from TT to develop design options using the safety tools
- ➤ Preliminary Review of Focus Area 1 Options Matrix
- ➤ Preliminary Review of Focus Area 2 Map



- ➤ Floyd Hill
- ➤ Region 3 Vail Pass
- ➤ Idaho Springs Transit Center
- ➤ Colorado Boulevard Reconstruction
- ➤ Clear Creek Greenway
- ➤ Fall River Road Bridge
- ➤ Smart 70 / RoadX
- ➤ Geohazard Mitigation Program
- ➤INFRA Grant Results Spring, 2018
- ➤ Circulation Partnership Symposium
- ➤ Variable Speed Limit Concept of Operations

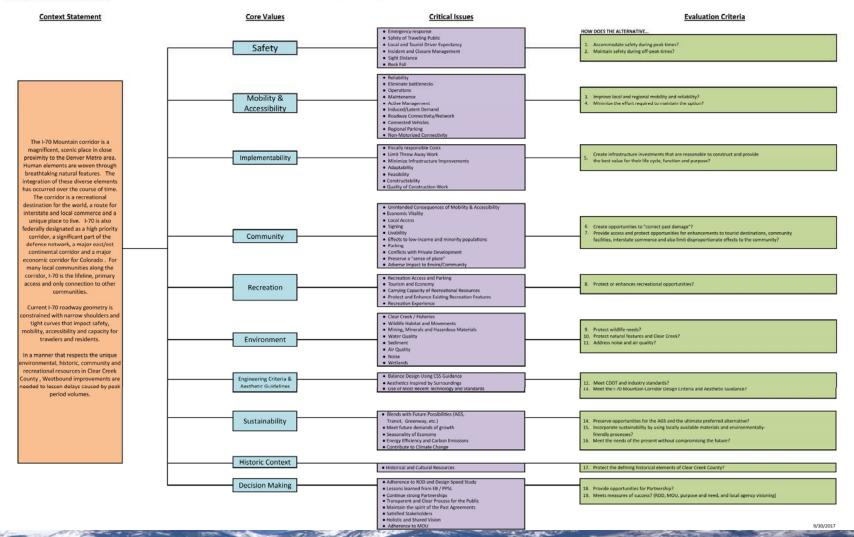




DEPARTMENT OF TRANSPORTATION

Region 1 I-70 Mountain Corridor 425A Corporate Circle, Golden Ph: 720.497.6900 Fax: 720.497.6901






LEGEND: SHADED ITEMS ARE COMPLETE

DRAFT Technical	Team Schedule														104	1											
																		nalysis									
ISSUES FOR TECHNICAL TEAM	2017											2018					-	2 <									- 1
January 11, 2018		JUL AUG				SEPT OCT NOV DEC											1AR	Α.	PR	MAY JUN			JUL AU			IG	
30110di y 11, 2010	-			4TH		4TH	-	4TH	2.0	5TH	-		4TH		*	-			4TH		-		4TH	-	4TH	2ND	
ISSUES		/EEK		EEK		EEK		EEK		EEK	WEEK		EEK		EEK	_	EEK		EEK		EEK		EEK	W			EEK
	+ "	T	***	I	'''	I	**	T	**	I	WEEK	**	LLK	**	LLN	1	LEK	''	LLK	741	LLK	- vv	LLK	***	LN	***	LIN
DISCUSSION ITEMS FOR REVIEW		_		_		-				_				-		_	-			-						_	
CONTEXT STATEMENT/CORE VALUES		_	+	0		7					-					-	-										
COMMUNITY CONSIDERATIONS/OPPORTUNITIES			*	Ŏ													\vdash										
CRITICAL ISSUES			*	_													ш										
EVALUATION CRITERIA			*														\Box										
VISIONING IDEAS			*														ш										
COMPONENTS AND DESIGN PARAMETERS																	Ш										
CONTEXT (SEGMENT DEFINITIONS)																	П										
ANALYSIS & SPECIFIC SAFETY RECOMMENDATIONS						•											\Box										
ROADWAY DEFINITION	+																\Box										
ROADWAY STRIPING OPTIONS							*																				
ROADWAY ALIGNMENT OPTIONS								*																			
ROADWAY WIDTH CONTEXT / FOOT BY FOOT									*																		
ROADWAY WIDTH SCENARIOS										*																	
SH 103 INTERCHANGE / FOCUS AREA 1	\perp										*						\Box										
WIDENING MEDIAN VS. MOUNTAIN / FOCUS AREA 2														*			\Box										
EMPIRE JUNCTION/ FOCUS AREA 3																*											
CORRIDOR SAFETY TOOLS											*																
ACCELERATION & DECELERATION LANES													*														
SIGNAGE/ATM																*	\Box										
CR 314	-	-														*	\vdash										
INTEGRAL COMPONENTS	-			-	-					-	-					<u> </u>	\vdash						-				
TRANSIT/PARKING	-									-						-	\vdash										
TURN-OUT LOCATIONS/EMERGENCY RESPONSE											*						\vdash										
GREENWAY	\top										*		*		*		ш										
DRAINAGE																											
AESTHETICS REVIEW																											
SNOW AND SAND REMOVAL																											
CONSTRUCTION CSS																											
PUBLIC INFORMATION																											
WILDLIFE MOVEMENT (ALIVE MEETINGS)	_														*		\sqcup										
INDUCED/LATENT DEMAND	_																\vdash										<u> </u>
ENFORCEMENT AND TRUCK OPERATIONS	_																\perp										
NOISE/AIR QUALITY	-	-	_	-	-		_	-	_	_	-		_		_	_	\vdash	_					_				—
ROD COMPATIBILITY	+-	_	_	_	_		_	_	_	_	_				_	_	*						_				Ь—
SUMMARY OF IMPACTS AND MITIGATION	+	+	-	-	-		-	-	-	-	-		-		-	-	*	_					-				<u> </u>
PROJECT BRANDING / REBRANDING													\perp	_ 													Ь


DISCUSS CRITERIA 🛨 DISCUSSION OF CONCEPTS

DECISION MATRIX / DECISION



OUTCOMES FROM ISSUE TASK FORCE MEETINGS

>ALIVE MEETING SUMMARY JANUARY 18, 2018




FOLLOW UP

>TRAFFIC OPERATION PROJECTIONS

- Traffic growth constrained by capacity at EJMT
- Opening day operations need to encompass 4 hours on Friday afternoon, 4 hours on Saturday morning and 4 hours on Sunday
- Traffic analysis shows this grows by 1 hour in 2035 to 5 hours each day

> FOCUS AREA 1 MATRIX

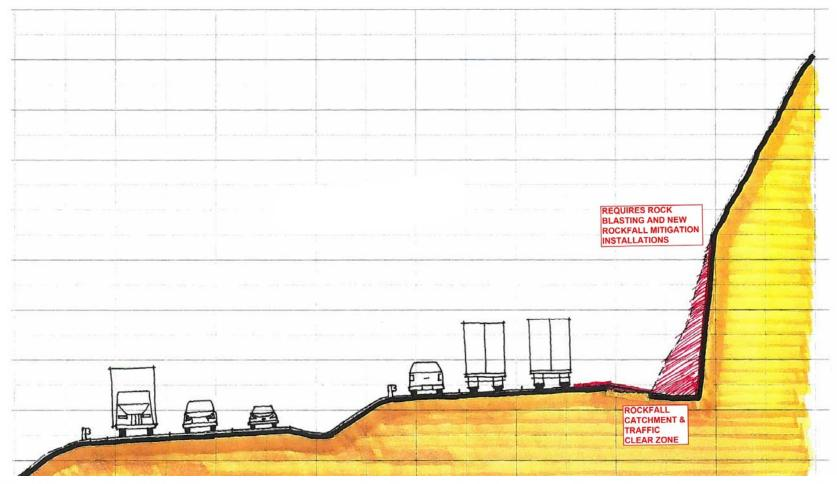


DISCUSS PROPOSED SOLUTIONS


> FOCUS AREA 2

- ✓ Mountain vs. Median Decision Locations
- ✓ Median Wall










> ROCKFALL TOOLBOX



> ROCKFALL TOOLBOX

Freestanding wall







Rock bolting

> ROCKFALL TOOLBOX

- Mesh
- Fence









> ROCKFALL TOOLBOX

 Rockfall landing area (catchment zone/area)






> SITE SPECIFIC CRITERIA

- Define Options
- Issue Specific Criteria?





NEXT STEPS

> PROCESS CHECK

- SAFETY TOOL BOX DESIGN
 CONCEPT RECOMMENDATION
- FUTURE MATRICES?
- ADDRESSING INTEGRAL COMPONENTS



PARKING LOT ISSUES

- Better define CSS during construction
 - Improved communication
 - Improved traffic control
 - Improved safety
 - School District issues during construction
- Public Health issues
- Modeling projections vs actual impacts (i.e., air quality, noise, vehicular trips)
- Residential Historic District in Idaho Springs
- Project Branding / Rebranding (i.e., express vs. peak period shoulder lane) – <u>February Meeting</u>
- > Broadband
- Variable Speed Limits
- Weigh Station Access



FUTURE TT MEETINGS

- > 2nd and 4th WEDNESDAY of the month
- 9 am to noon
- > CDOT Golden
- > NEXT MEETING: February 14, 2018

